Proven Mine Development Team Building The Next Intermediate Gold Producer

MINERA ALAMOS

Precious Metals Summit

Beaver Creek Virtual Conferences September 2020

TSX-V: MAI / OTCQB: MAIFF

Forward Looking Statements

This presentation contains certain "forward-looking statements". All statements, other than statements of historical fact, that address activities, events or developments that Minera Alamos believes, expects or anticipates will or may occur in the future are forward-looking statements.

Forward-looking statements are often, but not always, identified by the use of words such as "seek", "anticipate", "believe", "plan", "estimate", "expect", and "intend" and statements that an event or result "may", "will", "can", "should", "could", or "might" occur or be achieved and other similar expressions.

These forward-looking statements reflect the current internal projections, expectations or beliefs of Minera Alamos based on information currently available to Minera Alamos. Forward-looking statements are subject to a number of risks and uncertainties, including those detailed from time to time in filings made by Minera Alamos with securities regulatory authorities, that may cause the actual results of Minera Alamos to differ materially from those discussed in the forward-looking statements, and even if such actual results are realized or substantially realized, there can be no assurance that they will have the expected consequences to, or effects on Minera Alamos.

Minera Alamos expressly disclaims any obligation to update or revise any such forward-looking statements. This presentation is not for distribution to United State newswire services and not for dissemination in the United States. The securities discussed herein have not been and will not be registered under the United States Securities Act of 1933 (the "US Securities Act"), as amended, or the securities laws of any state and may not be offered or sold in the United States or to US persons (as defined in Regulation S of the US Securities Act) unless an exemption from registration is available.

The Preliminary Economic Assessments (PEA) discussed in this presentation are preliminary in nature, includes inferred mineral resources that are considered too speculative geologically to have the economic considerations applied to them that would enable them to be categorized as mineral reserves, and there is no certainty that the preliminary economic assessment will be realized. Economic studies will need to be completed prior to accurate guidance and projections can be provided.

Darren Koningen, P. Eng., President of Minera Alamos is the Qualified Person (within the meaning of National Instrument 43-101) responsible for the information contained in this presentation. To the best of knowledge, information and belief of Minera Alamos, there is no new material scientific or technical information that would make the disclosure of the mineral resources set out in this presentation to be inaccurate or misleading.

For further information on the technical data provided in this presentation, including the key assumptions underlying the mineral resource herein, data verification, quality assurance program, quality control measures applied, risks and uncertainties please refer to the SEDAR filings of Minera Alamos as listed below:

• NI 43-101 Technical Report titled "Mineral Resource Update and Preliminary Economic Assessment of the La Fortuna Gold Project, Durango State, Mexico" by CSA Global, dated July 13, 2018

Please note that all financial figures are in Canadian dollars, unless otherwise stated.

Covid-19

Given the rapidly evolving nature of the Coronavirus (COVID-19) pandemic, Minera Alamos is actively monitoring the situation in order to continue to maintain as best as possible the activities while striving to protect the health of its personnel. Minera Alamos' activities will continue to align with the guidance provided by local, provincial and federal authorities in both Canada and Mexico.

The company has established measures to continue normal activities while protecting the health of its employees and stakeholders. Depending on the evolution of the virus, measures may affect the regular operations of Minera Alamos, the participation of staff members in IR events outside Canada, and in-person meetings of the BOD. For more information please refer to releases dated March 18th, 2020 and April 3rd, 2020.



Investment Thesis Why invest in us? Multi-leveraged!

We are

PROVEN BUILDERS

- 3 successful mines put into production in last 13 years
- Strong operational expertise in heap leach mining
- Ability to expedite projects towards production and minimize initial CAPEX requirements

Our Execution

RISKS ARE MINIMIZED

- Cornerstone financial & technical partner: Osisko Gold Royalties
- Pro-mining Mexico ranks among the most favoured mining and exploration jurisdictions globally
- Assets located in prolific mining districts
- Fully funded to complete construction

We are **NEARING PRODUCTION**

- 100 % Owned Assets
- 3 high-quality, open pit development-stage assets
- Near-term production One permitted and under construction; Second nearing the end of the permitting process; Third about to commence development and permitting work

We have

GROWTH POTENTIAL

- Santana Resource Expansion & Follow up on new discoveries
- Significant exploration upside to grow resources and production profile
- Organic Production Growth
- Consolidation Plan Targeting Complementary Advance Projects



Capital Structure Company snapshot

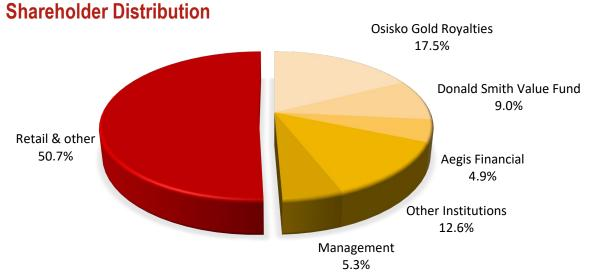
Capital Structure

Ticker	TSXV:MAI / OTCQB:MAIFF
Share Price (as of September 11 th , 2020)	C\$0.70
Basic Shares Outstanding	435.4M
Options	23.8M
Warrants	2.7M
Fully Diluted Shares Outstanding	461.9M
Market Capitalization (Basic)	C\$304.7M
Cash & Cash Equivalents	~C\$23M
Investment Holdings	~C\$3.8M
Debt ¹	C\$2.4M
Enterprise Value	C\$280.3M

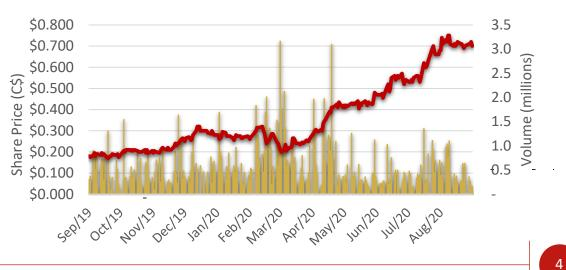
Analyst Coverage

Haywood Capital Markets	Kerry Smith
Roth Capital	Joe Reagor
National Bank Financial	John Sclodnick
Red Cloud Klondike Strike	Derek Macpherson
Cormark Securities	Brock Colterjohn

¹ Comprised of C\$2.0 million senior secured convertible loan provided by Osisko Gold Royalties Ltd. The loan bears an interest rate equal to LIBOR + 7.5% with interest and principal payable upon maturity in December 2020. Osisko Gold Royalties Ltd. has the option to convert the loan into a 1.0% NSR royalty on the La Fortuna Gold Project



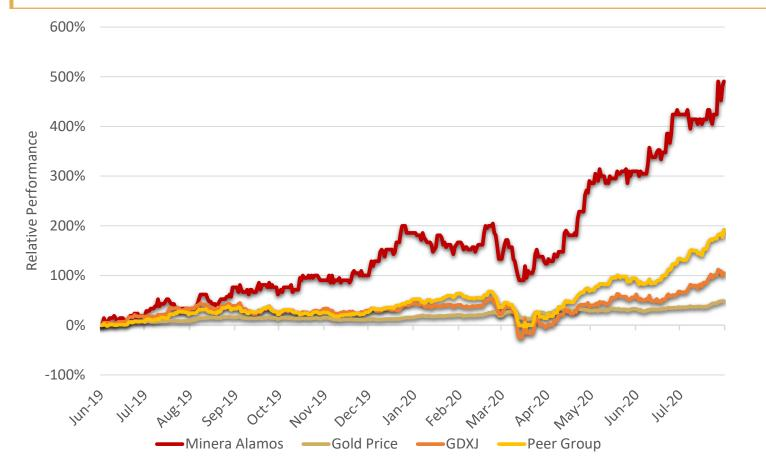
52-Week Stock Performance





Equity Performance Outperformance of Peer Group, Gold and GDXJ

MINERA ALAMOS PERFORMANCE VERSUS GOLD PRICE AND PEERS | SINCE JUNE 1, 2019



 Minera Alamos has outperformed each of the GDXJ, gold price, and its peer group since June 1, 2019

 Coupled with delivering on significant de-risking events such as the successful permitting/financing and initiation of construction at Santana, Minera Alamos has continued to create separation from its peers as it looks to leave the developer class behind as it enters 2021.



The Team Board of Directors

DARREN KONINGEN CEO, Director **DOUG RAMSHAW** President, Director BRUCE DURHAM Non -Executive Director RUBEN PADILLA Non-Executive Director

KEVIN SMALL Non-Executive Director

Metallurgist with +20 years of engineering/metallurgical experience and led the development of Castle Gold's El Castillo project prior to its sale to Argonaut Designed, constructed, commissioned and operated two gold heap leach operations in Mexico under budget and on time Mining Geologist with +25 years of experience the mineral resource sector as a former mining analyst and senior executive of several exploration companies with focus on mineral project evaluation, M&A and business development strategies supporting corporate growth; Director of Great Bear Resources **Geologist** with +40 years of experience in the mining and exploration industry and was a member/leader of various exploration teams credited with the discovery of several mines in the Hemlo and Timmins areas; President and CEO of Nevada Zinc Corporation **Geologist** with +25 years of of diverse mining and exploration experience focused on the Americas. He served as Exploration Country Manager in Peru and Colombia for AngloGold Ashanti and as Chief Geologist for the Americas exploration group; Currently Chief Geologist of Talisker Exploration Services Inc.

Mining Engineer with +30 years of experience in the mining industry as an operations leader to numerous mine operations and start-up projects. President and CEO of Jerritt Canyon Gold (100% owned by Sprott Mining Inc.). Former Director of Mine Operations at the Beta Hunt mine in Western Australia owned by Karora Resources Inc.



The Team Management

DARREN KONINGEN

CEO and Director

+20 years of engineering and metallurgical experience and led the development of Castle Gold's El Castillo project prior to its sale to Argonaut Gold. Designed, constructed, commissioned and operated two gold heap leach operations in Mexico under budget and on time

DOUG RAMSHAW

President, Director +25 years of experience in the mineral resource sector as a former mining analyst and senior executive of several exploration companies with focus on mineral project evaluation, M&A and business development supporting corporate growth; Director of Great Bear Resources

CHRIS CHADDER

Chief Financial Officer +20 years of financial management experience and has served in senior roles with various mining companies in all stages of the mining cycle including involvement in the development and commissioning of 3 mines in the last 10 years

FEDERICO ALVAREZ

Chief Operating Officer +30 years experience within academia, government and the mining industry, primarily in Mexico. Past VP Operations for Argonaut Gold and Castle Gold at the El Castillo gold mine in Durango; and for 10 years was Director of Mining Affairs for the State of Guanajuato

CHRISTOPHER SHARPE VP Project Development

+15 years of experience in mine planning, open pit geotechnical studies and financial modeling, 5 of which at Centerra Gold, where he started as Senior Mining Engineer and more recently Director, Projects & Technical Services. Former VP Engineering at Aurvista Gold and Senior Engineer at Aurico Gold

CAROLINA SALAS VP Technical Services

+15 years of of experience in design/ construction, operation, metallurgy and maintenance at various project sites throughout Mexico, 6 years were working at Peñoles. Oversaw all gold processing and recovery facilities at the Lluvia de Oro gold heap leach project in Sonora

MIGUEL CARDONA

VP Exploration +20 years experience as a

geological engineer in mineral exploration and underground and open pit mining operations. Led the 3x increase of El Castillo's gold resource for Castle Gold from 400 Koz to 1.2 Moz

VICTORIA VARGAS VP Investor Relations

+18 years of experience in the mining sector, she started her career at Kinross Gold Corporation and joined Alamos Gold Inc. in 2004 and led the effort to increase investor exposure and positively upgrade the company from the TSX Venture to the TSX.

High Quality Assets

MINERA ALAMOS

Santana – 100% owned La Fortuna – 100% owned Cerro de Oro – 100% owned* * Subject to a schedule of payments

Property Summary Mexican gold development project pipeline



SANTANA (Under Construction)

- Fully funded C\$10 million heap leach scheduled to be constructed by the end of 2020.
- The heap leach pad area has been cleared and is undergoing contouring ahead of clay placement and the pad liner installation
- Mining targeted to commence in Q1 2021

CERRO DE ORO (Scoping work)

- Noranda discovery from the early 1990s
- Extensive drilling and metallurgical work completed
- Development and Permitting work to commence in 2H 2020

LA FORTUNA (Permitting)

- Robust PEA Low capex and <1 year payback
- Post-tax IRR of 93% NPV (7.5%) US\$69.8M (starter pit)
- ~50,000 oz annual gold equivalent production
- All-in sustaining costs of US\$440/oz

Santana Project Near-term production opportunity

Low Capex (~C\$10m) Heap Leach Project Under Construction



LOCATION / INFRASTRUCTURE

- Sonora State, Mexico; 100% owned; 8,500 ha
- Accessible by paved highway
- 50 km SW of Alamos Gold's 3M oz Mulatos Gold Mine

MINE PLAN/STAGE

- Near-term production opportunity; pre-commercial bulk mining and leaching completed; rapid low-cost construction
- ~50,000 t mined to date with excellent recoveries; MIA/ETJ permits received in July/August 2019; Funding secured Dec '19
- Construction of initial proposed 25-30,000 oz/y operation underway (Mining to commence in Q4 2020 or early Q1 2021)

EXPLORATION UPSIDE

- +30,000 m of drilling to date; multiple high-priority exploration targets (additional pipes) identified across the property
- All zones are open along strike and at depth; Multiple new discoveries made during 2018 drill campaign; Phase 3 drilling ongoing



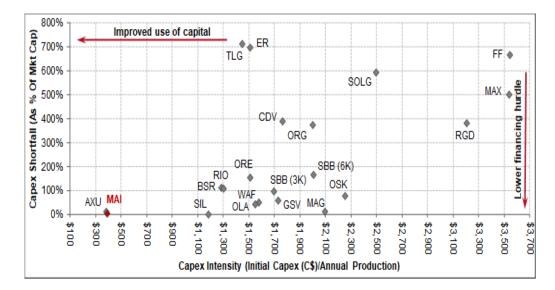
Economics Construction On Track

AN INDUSTRY LEADER IN CAPITAL INTENSITY / PRODUCTION OUNCE

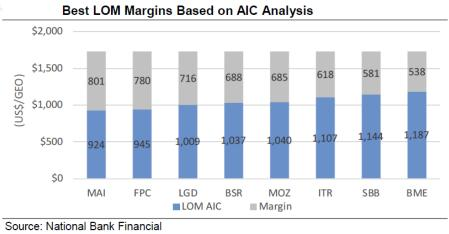
- \$6 million equity financing with largest shareholder Osisko Gold Royalties increasing their stake in the Company from 12.5% to 18.7% (**Completed**)
- One of four consecutive straight share (no warrant) financings now completed by the Company
- \$5 million 3% life-of-mine NSR (Completed)
- \$3 million optional facility (Available)
- Fully funded to complete construction of first mine

INDUSTRY LEADER AMONGST DEVELOPER PEERS IN LOM MARGINS

- According to National Bank vs their covered peer group companies
- At US\$1,725/oz gold Minera has the best LOM margins on an all-in-cost basis



Source: Cormark Securities





Santana Project **Construction Highlights**



TEST MINING COMPLETED

- ~50,000 t mined
- Recovered gold grade +0.67 g/t (~1,100 oz recovered)
- Various crush sizes tested <1/2"-5/8" up to 3" resulting in consistent recoveries across test sizes
- Excellent percolation eliminating the need for agglomeration

MINE CONSTRUCTION

- Main Construction work underway since June 2020
- Work ongoing after modest Covid related delays
- Explosive storage & detonator bunkers completed awaiting final inspection
- Heap leach pad area cleared of all vegetation and undergoing contouring ahead of clay screening and the pad liner installation
- Bypass road construction underway
- Plant columns fabricated; Contractor working on remaining steel structures for plant









Santana Project Construction Highlights



WATER TEST WELLS COMPLETED

- 5 locations were identified for further evaluation via reverse circulation (RC) drilling following a hydrological survey in Q4 2019.
- 800m of exploratory drilling (all holes combined)
- Water was discovered in all the target areas
- Casing and full-scale pump tests completed successfully; Necessary Conagua permits for two wells one for the operation and one for the local community currently being prepared for filing.

CRUSHING, SCREENING & AGGLOMERATION SYSTEM PURCHASE

- Design capacity of approximately 300 tph (5,000-6,000 tpd) taking run-of-mine ("ROM") heap leach material and crushing/screening (three stage crushing) to a fine size passing 3/8"
- The system will provide the opportunity to move crushing in-house as the Santana operation expands
- Acquired for a fraction of the replacement cost of the system (C\$1.2 million)





Santana Project Multiple Targets - New Discoveries

POTENTIAL TO DEFINE A SIGNIFICANT GOLD MINERAL DISTRICT - >1-2 MOZ POTENTIAL

Divisadero Zone (2018 & 2019 Drilling Discovery)

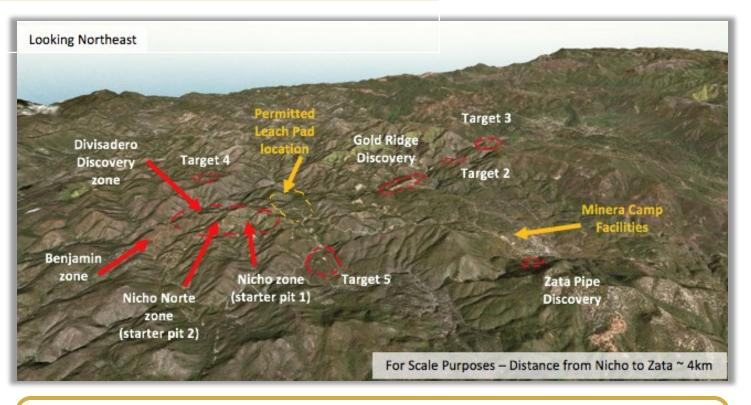
- Gold-silver discovery ~200m N of Nicho Norte
 - _ 95.7 m @ 0.85 g/t Au, 9.8 g/t Ag
 - _ 96.4 m @ 0.42 g/t Au, 3.6 g/t Ag
 - _ 133.6 m @ 0.56 g/t Au, 6.5 g/t Ag

Nicho Zone (Phase 2 Development)

- Mineralized from surface to depths of over 250m
- 2018 drilling highlights include:
- _ 127.0m @ 0.81 g/t Au
- 80.4m @ 1.05 g/t Au
- _ 247.9m @ 0.60 g/t Au

Nicho Norte Zone (Bulk Test Mining Completed)

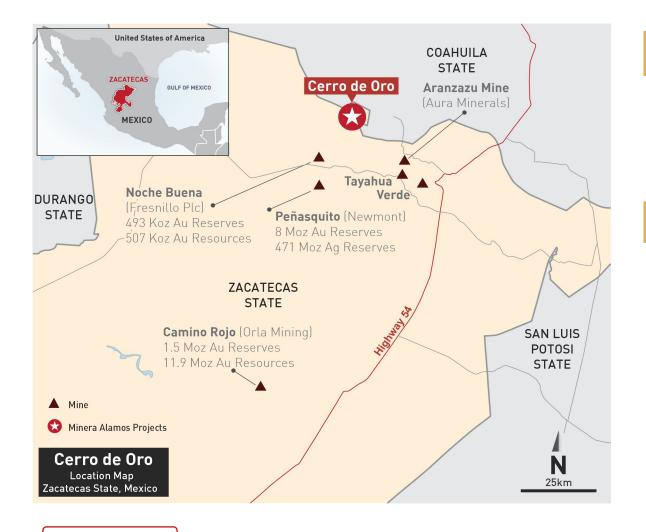
- Past drilling highlights include:
 - 93.0m @ 1.03 g/t Au
 - 74.7m @ 0.78 g/t Au



Phase 3 drilling underway with the expectation of approximately 6,000m to 7,500m over the remainder of 2020



Cerro de Oro Project Near-term development opportunity



MINERAVALAMOS

LOCATION / INFRASTRUCTURE

- Zacatecas State, Mexico; 100% owned*; 6,500 ha
- Accessible by paved highway
- 25 km N of Newmont's 8M oz Au/471 Moz Ag Peñasquito Mine

MINE PLAN/STAGE

- Near-term development opportunity; extensive metallurgical studies already completed; simple open pit heap leach envisioned
- Over 70 holes drilled to date defining a broad disseminated gold system within two zones
- Drafting of a NI43-101 maiden resource statement in progress
- Initiation of development activities including initial permitting work to begin in the second half of 2020

* Subject to a series of cash and stock payments over the next 4 years – see news release dated August 4th, 2020

Building out the Foundation Cerro de Oro Transaction Highlights

Accretive Development Stage Acquisition of New Pipeline Asset

- < 1% dilution to existing shareholders
- The majority of cash payments due over multiple years post Santana entering production

Adds An Advanced Gold Project in a Mining Friendly Jurisdiction

- Core claims acquired augment a large pre-existing land position
- Concepcion del Oro district hosts numerous multi-million ounce gold mines

El Castillo "look-a-like" To Be Developed by the Team that Built El Castillo

- Cerro de Oro exhibits many similarities to Castle Gold's El Castillo deposit which was built by the key members of Minera's operating team
- Most metrics would appear to favour Cerro de Oro over El Castillo following due diligence activities completed

Further differentiating Minera from Peers as we Build a Development Pipeline that Should Enable Organic Growth over Multiple Projects

- Asset level transactions where we maximize capital deployed in building mines than performing costly corporate actions
- Target Asset Number 3 now acquired; the Company remains vigilant for asset level transaction Number 4 and beyond

Initial Payments and Minimum Planned Expenditures Met From Non-Core Disposals

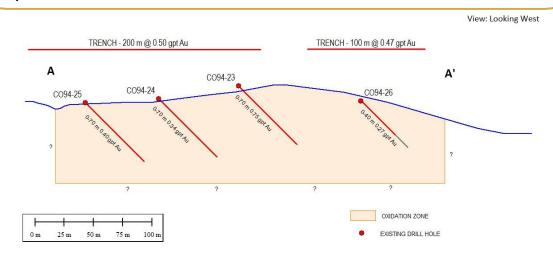
• Through a series of non-core asset disposals Minera has added close to \$1.4 million to treasury in the last 4-6 weeks which cover the new asset cost



Cerro de Oro Project Historic Exploration

"The Cerro de Oro gold project has many characteristics that mimic the El Castillo gold mine our team developed under the Castle Gold Corporation banner from 2007 until its eventual sale in 2010." – Darren Koningen, CEO

"Cerro de Oro contains a large disseminated gold system with a significant oxidation profile and an extremely low implied strip ratio indicated by pit shell modeling based on the significant historical drilling completed by previous operators."



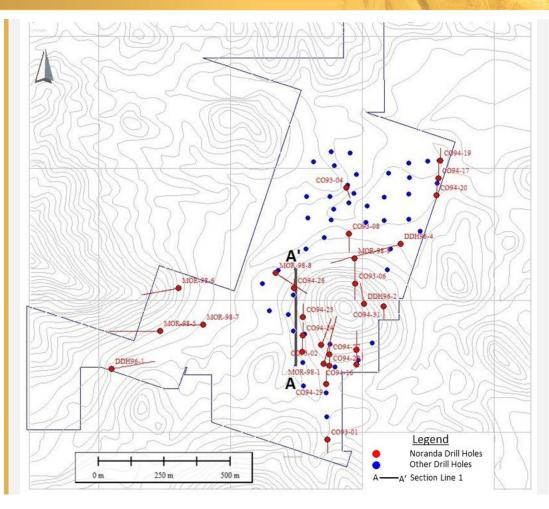
MINERAVALAMOS



Cerro de Oro Project Historic Exploration – Discovery Drilling

Hole Number	From (m)	To (m)	Interval (m)	Au Grade (g/t)	Zone
C094-19	0	92	92	0.45	North – oxide
C094-17	0	71	71	0.31	North – oxide
C094-20	0	77	77	0.29	North – oxide
C093-04	0	80	80	0.31	North – oxide
C094-26	0	40	40	0.27	South – oxide
C094-23	0	70	70	0.75	South – oxide
C093-02	0	45	45	0.54	South – oxide
C094-24	0	70	70	0.34	South – oxide
C094-25	0	70	70	0.40	South – oxide
C094-27	0	27	27	0.47	South – oxide
C094-28	0	38	38	0.66	South – oxide
C094-29	0	24	24	0.62	South – oxide
and	40	70	30	0.26	South – oxide
C093-06	0	30	30	1.29	South – oxide
C094-31	0	81.7	81.7	0.44	South – oxide
C094-32	0	38	38	0.44	South – oxide
and	74	102	28	0.31	South – oxide
C094-16	0	27	27	0.18	South – oxide
and	34	70	36	0.44	South – oxide

Initial reverse circulation ("RC") drilling was conducted in the 1990's by Noranda and was comprised of 26 widely spaced holes on approximately 100m to 200m spacings. The drill holes in this initial program were drilled to an average depth of approximately 75m with most holes ending in gold mineralization within oxide mineralization that would indicate potential for additional heap leachable gold mineralization beyond the limit of the drilling.

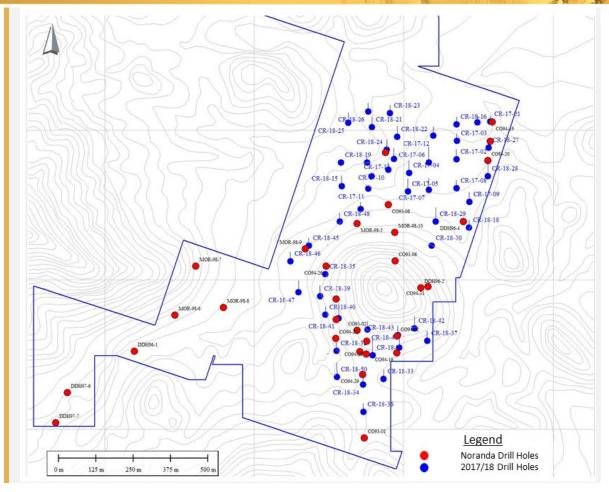


*As the Noranda drill results and trenching data are historic in nature, Minera Alamos has not been able to fully verify the data disclosed, including sampling, analytical, and test data underlying the information included within these pages



Cerro de Oro Project Historic Exploration Highlights – 2017/2018 PrivateCo

Hole	From (m)	To (m)	Interval (m)	Au Grade	Zone
Number				(g/t)	
CR-17-01	0	54	54	0.70	North – oxide
CR-17-04	10	122	122	0.42	North – oxide
CR-17-05	12	132	120	0.28	North – oxide
including	92	132	40	0.51	North – oxide
CR-17-10	2	66	64	0.38	North – oxide
CR-17-13	2	102	100	0.42	North – oxide
including	2	68	66	0.53	North – oxide
CR-18-17	12	66	54	0.76	North – oxide
CR-18-21	0	102	102	0.38	North – oxide
including	0	70	70	0.44	North – oxide
CR-18-22	2	108	106	0.26	North – oxide
CR-18-24	0	96	96	0.34	North – oxide
CR-18-25	0	102	102	0.31	North – oxide
including	0	60	60	0.41	North – oxide
CR-18-28	0	150	150	0.26	North – oxide
including	2	40	38	0.38	North – oxide
CR-18-32	0	72	72	0.47	South – oxide
including	0	32	32	0.67	South – oxide
CR-18-38	0	78	78	0.38	South – oxide
including	2	58	56	0.47	South – oxide
CR-18-40	0	66	66	0.33	South – oxide
including	0	24	24	0.62	South – oxide
CR-18-42	0	96	96	1.10	South – oxide
including	0	64	64	1.33	South – oxide
CR-18-43	0	74	74	0.37	South – oxide
including	0	42	42	0.50	South – oxide



*As the 2017-18 drill results are historic in nature, Minera Alamos has not been able to fully verify the data disclosed, including sampling, analytical, and test data underlying the information included within these pages

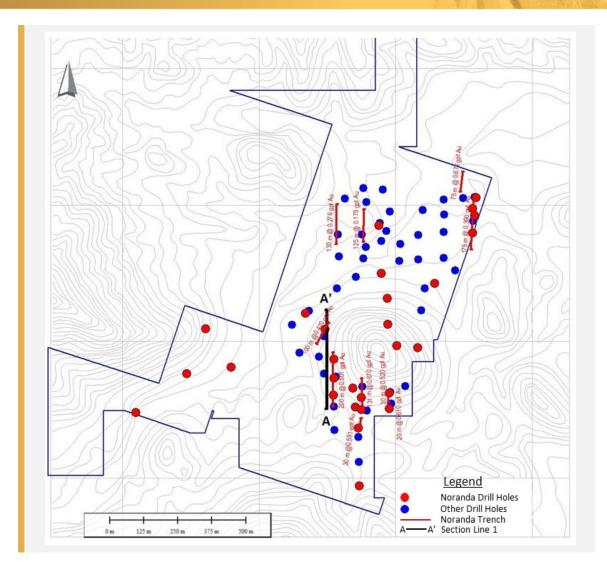


Cerro de Oro Project Historic Exploration - Trenching

Trench Length (m)	Au Grade (g/t)
75m	0.67 g/t
175m	0.39 g/t
130m	0.27 g/t
125m	0.18 g/t
100m	0.47 g/t
200m	0.50 g/t
131m	0.61 g/t
30m	0.52 g/t
20m	0.61 g/t
30m	0.59 g/t

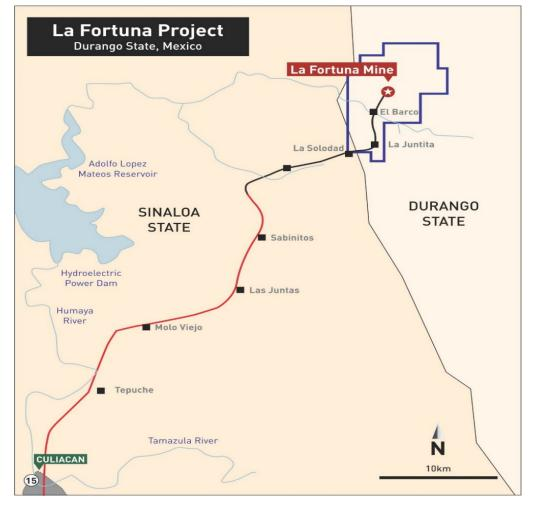
 Noranda also completed a comprehensive program of trenches that outlined large area of low grade disseminated gold mineralization.

*As the Noranda drill results and trenching data are historic in nature, Minera Alamos has not been able to fully verify the data disclosed, including sampling, analytical, and test data underlying the information included within these pages





La Fortuna Project PEA – High Grade Open Pit



LOCATION / INFRASTRUCTURE

- Durango State, Mexico; 100% owned
- ~6,200 ha
- Easily accessible via a 100 km road from Culiacan, the Capital of Sinaloa State
- State authorities are extending a 2-lane upgraded paved highway to the project including grid power

MINE PLAN/STAGE

- PEA contemplates a simple open-pit mine with initial 40-50K oz Au annual production and a low CAPEX start-up
- Major mill components procured and ready for shipping to site
- Final permitting drawing to a close Debt package negotiations underway
- 12-month build mine construction to be determined upon new project sequencing with Cerro de Oro project





La Fortuna Project PEA – Economic summary

Pre-Tax NPV (7.5%)	US\$103.8M
Pre-Tax IRR	122%
After-Tax NPV (7.5%)	US\$69.8M
After-Tax IRR	93%
Pre-Tax Payback Period	9 months
After-Tax Payback Period	11 months
Ave. Annual Production	43k oz Au, 220K oz Ag 1,000 t Cu (50k oz AuEq)
Preproduction Capital	US\$26.9M
LOM Average AISC	US\$440/oz
Mine Life	5 years
Mill Throughput (avg. tpd)	1,100
Mill Grade & Recovery	3.68 g/t Au (90% recovery)
Gold Price	US\$1,250/oz
Silver Price	US\$16/oz
Copper Price	\$5,725/tonne
FX Rate (CDN\$/US\$)	0.77

93%

STRONG IRR After-Tax

US\$1,250/oz

PRUDENT Gold Price Assumption

11 Months

EXCELLENT After-Tax Payback Period

Notes:

1. AuEq – gold equivalent ounces.

"AISC per ounce" is a non-GAAP financial performance measure with no standardized definition under IFRS.
 Base case prices for gold, silver and copper were assessed at values approximately 2%-7% below the 3 year trailing average prices for each of the metals and below the majority of the publicly available forward looking estimates available as of July 2018.

4. Further details are provided in the Company's press release dated August 16, 2018.



PEA Cautionary Note: Readers are cautioned that the PEA is preliminary in nature and there is no certainty that the PEA results will be realized. Mineral resources are not mineral reserves and do not have demonstrated economic viability. Additional work is needed to upgrade these mineral resources to mineral reserves.

Value Proposition

MINERA, ALAMOS

Growth Model Path to intermediate production

SANTANA

- Low Capex build supported by royalty
- Expand resource → 1Moz from operations
- Construction Underway

MINERAVALAMOS

• Mining Q4 '20/Q1 '21

CERRO DE ORO

- Low Capex Build
- Commence Permitting
- Construction could begin Q4 2021
- Permitting H2 2020/H1 2021

1st SANTANA EXPANSION

- Exploration driven expansion derived from ongoing drilling activities
- Expand resource and potential production profile from internal financial resources
- Expansion H2 2021 onwards

LA FORTUNA

- Low Capex Build supported by royalty and internal financial resources
- Expand resource from operations

2020 - 2023

Construction 2022

ACQUIRE 4TH ASSET


- Targeting +/- 700K quality ounces
- Low Capex
- Large land package
- Significant Exploration Upside



Targeting >

200,000 oz/y

Executing in 2020 – The Transition to Gold Producer



Thank you

MINERA ALAMOS

For more information contact us: Info@mineraalamos.com

Or visit us at : Mineraalamos.com

in f

TSX-V: MAI / OTCQB: MAIFF